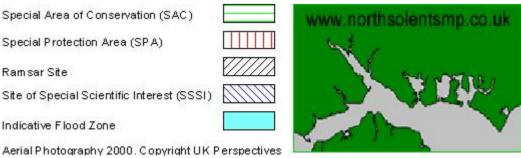
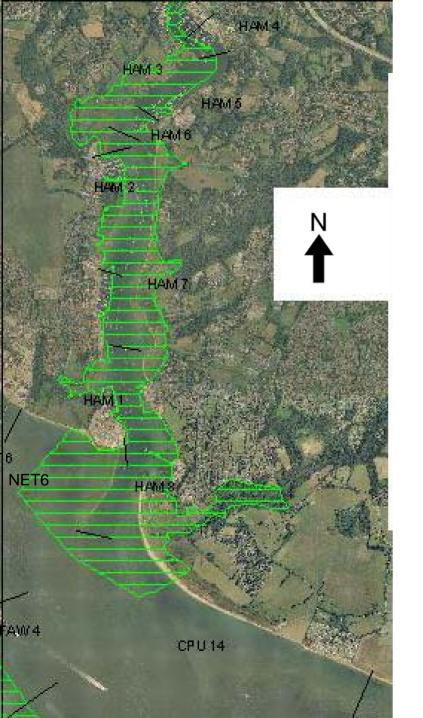


NET6 Hamble Oil Terminal to Hamble Common Point HAM1 Hamble Common Point to Satchell Marshes HAM2 Satchell Marshes to Badnam Creek HAM3 Badnam Creek to Lands End Lane HAM4 Lands End Lane to Swanwick Shore Road HAM5 Swanwick Shore Road to Crableck Marina HAM6 Crableck Marina HAM7 Crableck Marina to Warsash North HAM8 Warsash North to Hook Park CPU14 Solent Breezes to Hook Lake





NET6 Hamble Oil Terminal to Hamble Common Point
HAM1 Hamble Common Point to Satchell Marshes
HAM2 Satchell Marshes to Badnam Creek
HAM3 Badnam Creek to Lands End Lane
HAM4 Lands End Lane to Swanwick Shore Road
HAM5 Swanwick Shore Road to Crableck Marina
HAM6 Crableck Marina
HAM7 Crableck Marina to Warsash North
HAM8 Warsash North to Hook Park
CPU14 Solent Breezes to Hook Lake

Special Area of Conservation (SAC)

Special Protection Area (SPA)

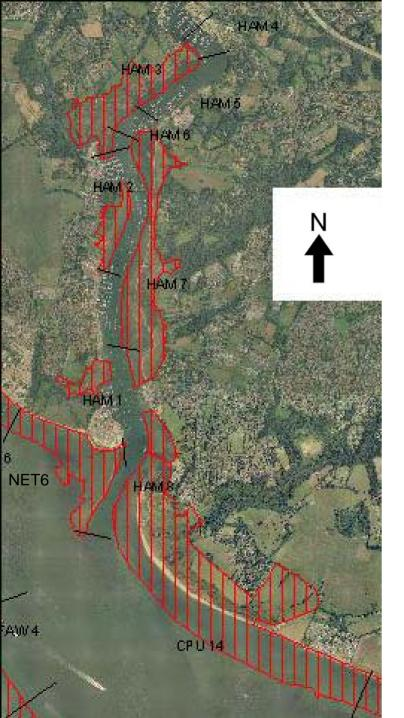
Ramsar Site

Site of Special Scientific Interest (SSSI)

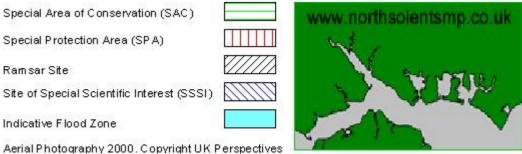
Indicative Flood Zone

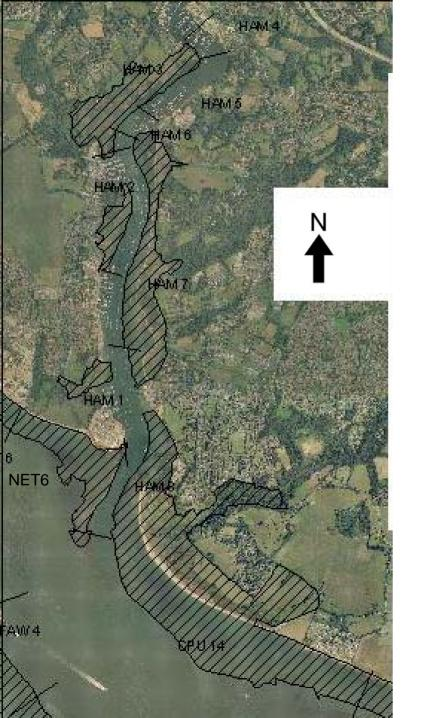
Aerial Photography 2000. Copyright UK Perspectives



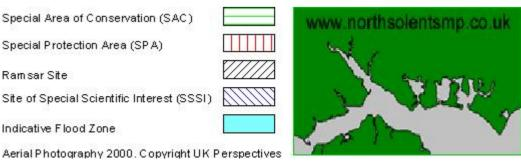


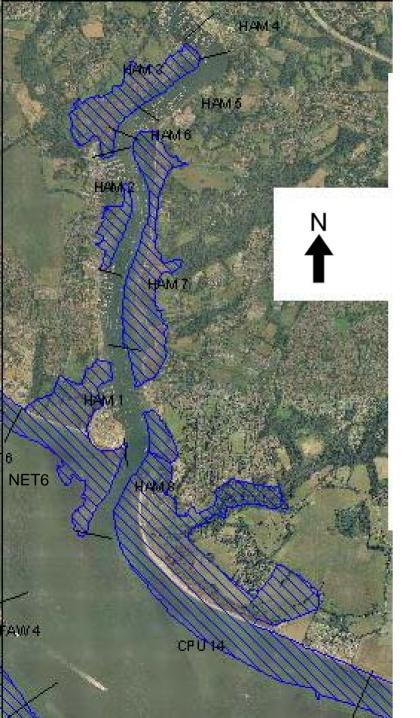
NET6 Hamble Oil Terminal to Hamble Common Point HAM1 Hamble Common Point to Satchell Marshes HAM2 Satchell Marshes to Badnam Creek HAM3 Badnam Creek to Lands End Lane HAM4 Lands End Lane to Swanwick Shore Road HAM5 Swanwick Shore Road to Crableck Marina HAM6 Crableck Marina HAM7 Crableck Marina to Warsash North HAM8 Warsash North to Hook Park CPU14 Solent Breezes to Hook Lake



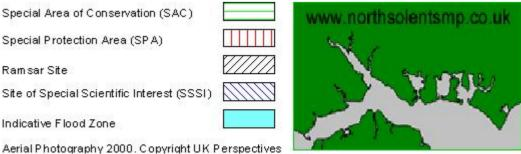


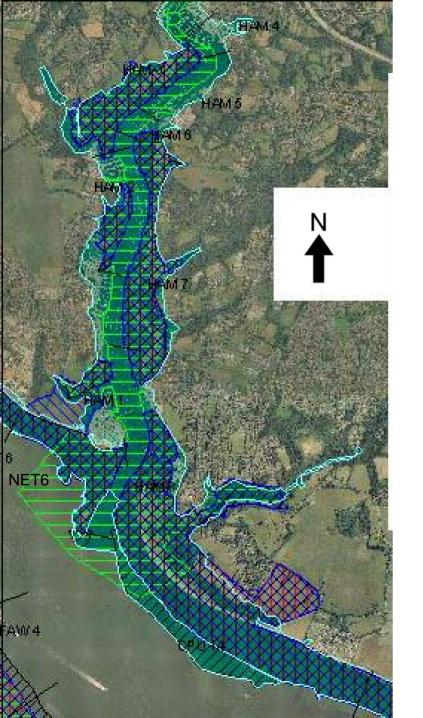
NET6 Hamble Oil Terminal to Hamble Common Point HAM1 Hamble Common Point to Satchell Marshes HAM2 Satchell Marshes to Badnam Creek HAM3 Badnam Creek to Lands End Lane HAM4 Lands End Lane to Swanwick Shore Road HAM5 Swanwick Shore Road to Crableck Marina HAM6 Crableck Marina HAM7 Crableck Marina to Warsash North HAM8 Warsash North to Hook Park CPU14 Solent Breezes to Hook Lake





NET6 Hamble Oil Terminal to Hamble Common Point HAM1 Hamble Common Point to Satchell Marshes HAM2 Satchell Marshes to Badnam Creek HAM3 Badnam Creek to Lands End Lane HAM4 Lands End Lane to Swanwick Shore Road HAM5 Swanwick Shore Road to Crableck Marina HAM6 Crableck Marina HAM7 Crableck Marina to Warsash North HAM8 Warsash North to Hook Park CPU14 Solent Breezes to Hook Lake





NET6 Hamble Oil Terminal to Hamble Common Point
HAM1 Hamble Common Point to Satchell Marshes
HAM2 Satchell Marshes to Badnam Creek
HAM3 Badnam Creek to Lands End Lane
HAM4 Lands End Lane to Swanwick Shore Road
HAM5 Swanwick Shore Road to Crableck Marina
HAM6 Crableck Marina
HAM7 Crableck Marina to Warsash North
HAM8 Warsash North to Hook Park
CPU14 Solent Breezes to Hook Lake

Special Area of Conservation (SAC)

Special Protection Area (SPA)

Ramsar Site

Site of Special Scientific Interest (SSSI)

Indicative Flood Zone

Aerial Photography 2000. Copyright UK Perspectives

